# Progress Report 20 July 2007

# Monitoring, Tagging, Feeding Studies, and Restoration of Killer Whales in Prince William Sound/Kenai Fjords in 2007

We have completed three trips in 2007. One in Prince William Sound 28 April – 4May and one in Kenai Fjords 9-14 June and our most recent trip in Prince William Sound on 1-13 July. We worked with Youth Area Watch on 12 and 13 May and successfully encountered and worked on whales with the students. We have had some problems with weather, particularly on the first trip in April which was considerably shortened by weather. Our next trip will be 30 July-8 August and another trip will be 15 July-26 August and a final trip 7-21 September. We expect to deploy the remaining tags and complete monitoring and gather additional feeding habit data.

Tags have been deployed on 4 whales and we obtained 10 biopsy samples and 5 scale samples on completed trips. We have identified all members of the AD5 pod, AD16 pod, AK pod, AI pod and part of AB and part of AJ pod and part of the AT1 population in our annual monitoring of individuals.

Tags were placed successfully on AK1, AD6, AT109, and AJ25. Unfortunately the tag on AJ 25 proved defective and did not transmit properly. Attached (Figure 1-3) are recent tracklines from three tagged whales.

We were able to resight and document the healing of wounds from tag attachment in 2006 on two whales. The flesh was completely healed and smooth on both animals (AK1 and AJ21) with only a small depression visible from a posterior view of the fin marking the location where the tag had been.

Additionally, we are on track with our publishing schedule having completed "Ongoing population level impacts on killer whales (*Orcinus orca*) eighteen years following the *Exxon Valdez* oil spill in Prince William Sound, Alaska" as promised in the original proposal. It was submitted and accepted by Marine Ecological Progress Series pending changes based on reviewers comments.

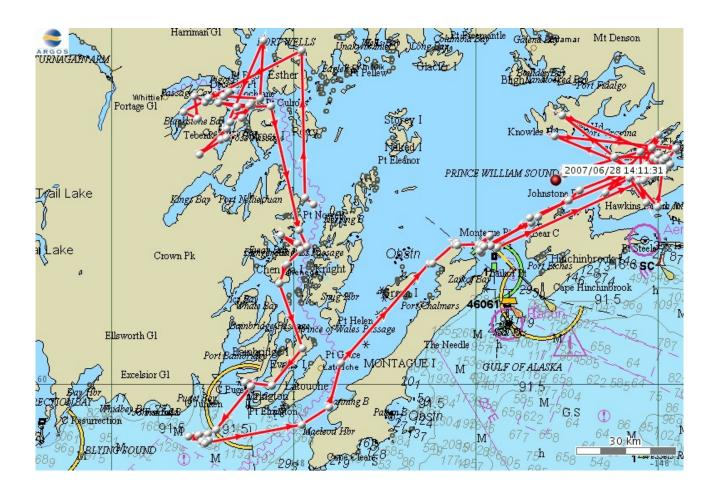


Figure 1. Trackline of AK1 during 19 June-28 June 2007. AK1 (AK pod) then continued to use the southeastern Sound for the next 10 days.

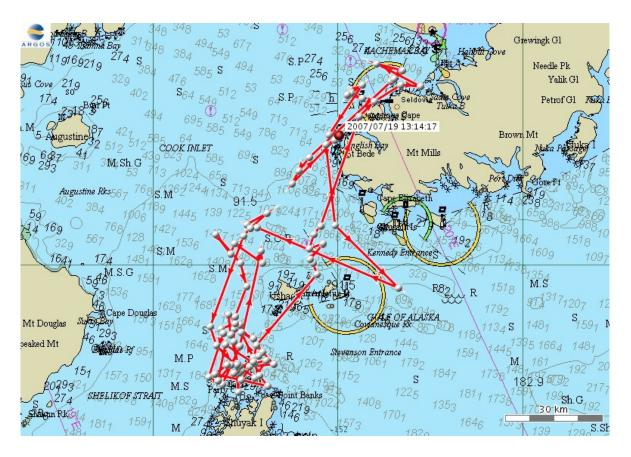


Figure 2. Trackline of AD06 (AD05 pod) for 10-19 July. After using Kenai Fjords/Resurection Bay for most of May and until mid June, this pod then moved quickly to the Barren Islands/Shuyak area where they have been since that time, with a recent movement into Kachemak Bay

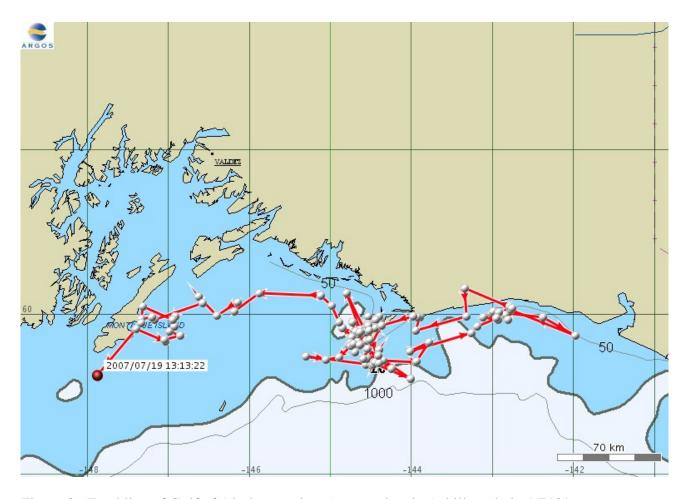


Figure 3. Trackline of Gulf of Alaska transient (mammal eating) killer whale AT109 who has covered over 300km of coastal waters in the 10-19 July period.

#### PROPOSAL SIGNATURE FORM

THIS FORM MUST BE SIGNED BY THE PROPOSED PRINCIPAL INVESTIGATOR AND SUBMITTED ALONG WITH THE PROPOSAL. If the proposal has more than one investigator, this form must be signed by at least one of the investigators, and that investigator will ensure that Trustee Council requirements are followed. Proposals will not be reviewed until this signed form is received by the Trustee Council Office.

By submission of this proposal, I agree to abide by the Trustee Council's data policy (*Trustee Council Data Policy*\*, adopted July 9, 2002) and reporting requirements (*Procedures for the Preparation and Distribution of Reports*\*\*, adopted June 27, 2007).

PROJECT TITLE:	Monitoring, Tagging, Feeding Studies, and
Restoration of Killer Wh	ales in Prince William Sound/Kenai Fjords in 2008
Printed Name of PI:	Craig O. Matkin
Signature of PI:	Craig O. Matkin Date _July 19,2007
Printed Name of co-PI:	
Signature of co-PI:	Date
Printed Name of co-PI:	
Signature of co-PI:	Date

<sup>\*</sup> Available at www.evostc.state.ak.us/Policies/data.htm

<sup>\*\*</sup> Available at www.evostc.state.ak.us/Policies/guidelines.htm

Trustee Council Use On Project No:  Date Received:	PROPOSAL SUMMARY PAGE (To be filled in by proposer)
Project Title: Killer	Monitoring, Tagging, Feeding Studies, and Restoration of Whales in Prince William Sound/Kenai Fjords in 2008
Project Period:	October 1, 2007 – September 30, 2008
Proposer(s):  North	Craig O. Matkin <a href="matkin@acsalaska.net">cmatkin@acsalaska.net</a> Gulf Oceanic Society 3430 Main St Suite B1 Homer, Alaska 99603
	,
Study Location:	Prince William Sound, Kenai Fjords
population killer w serious losses at the seeks to extend the program to examine habits using observexamine the potent whales in the near seals and sea otters programs for tour work to help fosterwhales	the project is a continuation of the monitoring of AB pod and the AT1 hale populations in Prince William Sound. These groups of whales suffered the time of the spill and have not recovered at projected rates. This proposal escope of the basic monitoring to include an innovative satellite tagging the habitat preference and to aid in a more extensive examination of feeding vational and chemical techniques. Results will allow us to more closely ital for restoration. The project will more clearly delineate the role of killer shore ecosystem and possible effects on the restoration recovery of harbors. Community based initiatives such as Youth Area Watch and educational boat operators educational programs will continue to be integrated into the restoration improving public understanding and reducing harassment of the
Funding:	EVOS Funding Requested: FY 08 \$ 129.6 (must include 9%GA)
	TOTAL:
	Non-EVOS Funds to be Used: FY 08 \$ 35.6
TOTAL:	
Date:	19 July 2007

# Monitoring, Tagging, Feeding Studies, and Restoration of Killer Whales in Prince William Sound/Kenai Fjords in 2008

(Request for Extension – Year 2)

#### I. NEED FOR THE PROJECT

#### A. Statement of Problem

The proposed project is a continuation of a project funded under the 2007 RFP. They address the lingering effects of the *Exxon Valdez* oil spill in Prince William Sound. It includes a continuation of the monitoring of AB pod, other major resident pods and the AT1 population of killer whales. It includes an innovative satellite tagging program that is being used to examine habitat preference and to aid in a more extensive examination of feeding habits using observational and chemical techniques. Results will allow us to more closely examine the potential for restoration for the non-recovered AB pod and the depleted AT1 population.

On March 31, 1989 AB pod was observed in oil sheens and six of the 36 pod members were missing. A total of 14 whales were lost from resident AB pod in the two years following the Exxon Valdez oil spill and there was no recruitment into the pod during those years. Since that time the social structure within AB pod has shown signs of deterioration. Maternal groups have traveled independently or with other pods, and pod members have not consistently traveled with closest relatives. Although 4 calves were recruited during the period 1992-1994, there were 5 additional mortalities in 1994. If we include the AB25 subpod which contained 11 individuals in 2006, AB pod now contains 29 individuals versus 36 the year prior to the spill. The AB25 subpod has been traveling with with AJ pod following the spill which is unprecedented in our work or in other work on resident killer whales in the North Pacific. The rate of mortality observed in AB pod after the oil spill far exceeds that recorded for 10 other resident pods observed in southern Alaska over the past 19 years or for 19 pods in British Columbia over the past 26 years (Matkin et al 1999, Matkin et al 2003). Although it appears the AB17 and AB10 and AB 25 sub-pods are slowly recovering, population modeling indicates recovery of these subpods will not be complete until 2015 due to the loss of females and juveniles at the time of the spill and the reduced reproductive potential of these groups.

Nine whales from the transient AT1 group have not been observed since 1989. Two additional AT1 whales have not been sighted for seven years. Another member of this group stranded and died on a beach near Cordova, Alaska in July 2000 and another stranded and died in 2001 on Hinchinbrook Island. Another AT1 whale stranded and died on Latouche Island in spring 2003. From genetic and photographic data from beached whales, five of these fourteen missing AT1 group whales are known to be dead. Although transient killer whale social structure is not fully understood, we are confident that the other missing AT1 whales also are dead as no AT1 whale has been resighted after missing from our observations for more than 4 years. Statistical analysis backs up this

supposition and indicates that they have either died or permanently emigrated from the area. Since there is no record of these whales in adjacent regions and they appear to have a limited range, it is almost certain that the missing AT1 whales are dead.

Twenty two years of systematic data collected under public and private funding have been placed in a specially designed GIS database currently housed at the NGOS offices in Homer and at Alaska Sea Life Center, Seward, Alaska. The database contains nearly 1000 records of encounters with killer whales in and near Prince William Sound and Kenai Fjords, Alaska. Analyses have determined large-scale differences in spatial distribution patterns between resident and transient whales over time (Scheel et al. 2001).

Without more accurate information on killer whale range, habitat preferences, feeding locations and prey species on a pod by pod basis we cannot judge possible restoration strategies. In this project we will use satellite tagging technology recently developed by the ASLC and NGOS to look at movements of specific groups primarily the AT1 transients and AB pod. Tags will allow relocation of these pods or groups and possibly permit additional encounter time for obtaining feeding data from observation and biopsy. In addition we will monitor longer term movements remotely using locations downloaded daily from the Argos satellite system and to determine use of habitat by these whales.

Feeding habits data will be collected during our long-term follows of killer whales. Resident killer whales are primarily salmon feeders (at least during the spring, summer and fall) and transient killer whales eat solely marine mammals including harbor seals, Dall's porpoise, harbor porpoise, and Steller sea lions (Saulitis et al 2000). Although we have observed only harassment of sea otters and sea otters do not appear to be declining in the region, transient killer whales could potentially switch to this prey as has been postulated as the reason for the sea otter decline in the Central Aleutians (Estes et al 1998). Observations of feeding behavior will be coupled with contaminant/ stable isotopes/lipid fatty-acid analysis as an aid in determination of killer whale feeding habits. Preliminary chemical analysis indicates different feeding preferences for different pods and lineages in the region. The DDT/PCB ratios and ppDDT/Total DDT ratios from biopsy samples indicate whales are not leaving the northern Gulf of Alaska to feed and are dependent on a prey concentrations in the northern Gulf of Alaska.

The AT1 group is now recognized as depleted under the Marine Mammal Protection Act. The results of the Integral Consulting review suggest is be considered as damaged by the spill and not recovering. It appears that 14 of the original 22 members of AT1 group of transient killer whales have apparently died since 1989 (Saulitis et al 2005) and there has been no recruitment within the group. Recovery for this group seems doubtful at this time. This project will continue to monitor the status of AB pod and the AT1 group and use innovative tagging and analytical techniques to examine restoration and recovery possibilities for these whales.

#### B. Relevance to 1994 Restoration Plan Goals and Scientific Priorities

The The status of AB pod is considered "not recovered" at this time. AB pod now contains approximately 29 whales, but numbered 36 whales before the spill and was a unified pod. The AB25 subpod no longer travels with AB pod, but has attached itself to AJ pod. The AT1 transient group has also failed to recover from the 9 mortalities

suffered following the spill and may number as few as 7 individuals at this time. This project continues monitoring the lingering oil spill effects and assesses recovery of AB pod and AT1 group killer whales following the *Exxon Valdez* oil spill provides funding for analysis and publication and will examine restoration possibilities for killer whales.

Satellite tagging studies will help determine locations of important killer whale feeding habitat and examine restoration possibilities via protection of important habitat or enhancement/protection of fish and marine mammal populations. We will continue the slow process of examining feeding habits of killer whales using observational and chemical techniques and provide data to aid in examination of effects of predation on the the nearshore ecosystem and on relevant prey species. Data from this project will be suitable for use in future modeling projects. Harbor seals are currently known to be a major prey item for the AT1 transient killer whales, and we are concerned that sea otters could also become an important prey. Recent evidence from stomach contents that indicates AT1 whales are preying on sea otters to some extent. Also, resident killer whales, including AB pod, are important near-shore predators on salmon. Previous work (Saulitis et al 2000) has indicated specific species may be important: detailed food habits studies will more clearly delineate species of salmon involved and examine the restoration potential of producing/protecting particular salmon species.

An important part of the restoration plan is the long term monitoring of non-recovering and not-recovered resources. An annual killer whale database of spanning 23 years now exists with an associated spatial database in GIS format. Details of all encounters as well as behavioral data in a spatial context are readily available. This is linked to our photographic identification database that includes identifications of all individuals from each frame of film for every encounter logged in the GIS system.

Restoration also has a strong community involvement aspect to foster understanding and reduce harassment of these whales. We are part of the Youth Area Watch program which provides the opportunity for young students to accompany us during our research. In addition, we provide research results and educational briefings to tour boat operators in both Seward and Whittier on a regular basis. We maintain a monitoring program that examines tour boat interactions with killer whales and seeks to reduce harassment of specific groups including the AT1 transients. We collaborate with the environmental monitoring program at Chenega village and exchange information on a regular basis.

#### **PROJECT DESIGN**

## A. Objectives

- 1. To provide photographic population monitoring of resident killer whale pods, including the non-recovered AB pod in order to determine status. Also monitor the depleted AT1 transient group which has lost over half its members since the spill.
- 2. To use remotely attached satellite tags to aid in detailing habitat use and to allow relocations of pods for food sampling studies. Suggest restoration alternatives from feeding habit and habitat use data.

- 3. Examine seasonal feeding habits, particularly of AB pod and other resident type pods to determine specifics and timing and predation using observational methods based on collection of fish scales from kill sites and using stable isotope and lipid/fatty acid analysis to corroborate and/or extend field observations. To examine possible restoration through enhancement of particular salmon prey species
- 4. To complete journal papers on the assessment of long-term effects of the *Exxon Valdez* oil spill on AB pod and AT1 population (submitted, spring 2007) on resident killer whale population dynamics (analysis completed summer 2007 submission spring 2008). Journal papers on tagging studies are also planned.
- 5. To provide data for assessment of the role of transient and resident killer whales in the near-shore ecosystem; to monitor any changes in feeding habits in this area based on previously published dietary information (Saulitis et al 2000).
- 6. To continue to work with local groups (Youth Area Watch, tour boat operators/industry) in providing community involvement with our work and promote restoration through education and reduction in harassment.

## B. Procedural and Scientific Methods

Our work depends on accurate photo-identification of each individual in each pod/group that regularly uses the Sound, particularly AB pod and the AT1 population. It is important that researchers maximize the time actually spent with resident killer whales (particularly AB pod and other resident whales) to insure thorough identification of all individuals and meet other objectives of this proposal which now amended to include satellite tracking and detailed food habits evaluation.

Methods proposed to obtain photographic data necessary to meet monitoring objectives will be similar to those used by the NGOS in Prince William Sound/Kenai Fjords for the past 22 years. Searches for whales will not be made on random transects, but based on current and historical sighting information. In addition whales will be located by listening for killer whale calls with a directional hydrophone (calls can be heard up to 10 miles away), or by responding to VHF radio calls from other vessels reporting sightings of whales. We have developed network of cooperating vessel owners and tour boat operators that regularly report whale sightings. In addition, requests for recent killer whale sightings will be made routinely on hailing Channel 16 VHF and working channel 77. Finally, we will use satellite tracking positions, when possible, to direct searches for individuals and groups.

A vessel log and chart of the vessel track will kept for each day the research vessels operate. Nobletech software and a laptop computer configured with GPS will automatically record the research vessel track in real time. The elapsed time and distance traveled will be recorded and vessel track plotted. Record will be made of the time and location of all whale sightings and the weather and sea state noted at regular intervals.

Data from each encounter will be stored in an access database and trackline and all vessel and whale tracklines stored in a GIS database. This data system will be used in 2008 to log all encounters and summarize effort. Data recorded will include date, time, duration, and location of the encounter. Rolls of film exposed and the estimated number of whales photographed will also be recorded. A chart of the whales' track line during the encounter will be completed and the distance traveled by the vessel with the whales will be calculated by GIS on a daily basis. We will link general behavior of the whales (i.e. feeding, resting, traveling, socializing, milling) to location and time.

Photographs for individual identification will be taken of the port side of each whale showing details of the dorsal fin and gray saddle patch. Photographs will be taken at no less than 1/1000 sec using Fuji Neopan 1600, a high speed black and white film. A Nikon F-100 auto focus camera with internal motor drive and a 300 mm f4.5 auto focus lens will be used. Digital photographs are taken as a backup using a Nikon D200 SLR camera, but film is still our primary recording medium. When whales are encountered, researchers will systematically move from one subgroup (or individual) to the next keeping track of the whales photographed. If possible, individual whales will be photographed several times during each encounter to insure an adequate identification photograph. Whales will be followed until all whales are photographed or until weather and/or darkness make photography impractical.

All photographic negatives will be examined under a Wild M5 stereomicroscope at 9.6 powers. Identifiable individuals in each frame will be recorded. When identifications are not certain, they will not be included in the analysis. Unusual wounds or other injuries will be noted. Photographic negatives will be analyzed using a photographic database that spans 22 years.

Recently we have accomplished the first successful remote attachments of satellite transmitters to killer whales using a crossbow arrangement and small barbed tag that attaches to the dorsal fin of the whale. Resighting data indicates mimimal scarring after the tag drops off. The prototype position-only satellite transmitter that we are proposing to deploy is approximately 3.8 cm in diameter in a half dome shape, with a maximum height of 2.2 cm. The transmitting antenna is approximately 1.5 mm in diameter and 17 cm long sticking out of the center of the half dome. On the flat side, opposite the point of the antenna protrusion will be one or two barbed attachment post that will be 5 cm long and 0.6 cm in diameter. Attachments will be made from distances of approximately 6-8 meters using either a crossbow (e.g. Barnett Wildcat 170 pound bow or similar). Uplink schedules are set prior to tagging and data received through the Argos satellite system. We have had attachment times of up to 2 months in our tagging in Prince Willam Sound in 2007. Reaction to application of the tags is slight and scarring after the tag drops off is minimal based on resight data from animals tagged in 2006. As part of this project we will attempt to place 9 additional tags on different whales in 2008, looking at variations in habitat use by the different pods. We will access positions from the field on a daily basis to find individuals, in addition to compiling a long term record of movements.

Field observations of feeding will be made and prey parts collected when possible. Scales are retrieved from fish predations events and read for species and age at the Pacific Biological Station in Nanaimo, British Columbia, where a scale laboratory has been established and certified for over 20 years. If mammal prey species cannot be

identified visually, then genetic analysis will be conducted if bits of prey remains are collected. The University of British Columbia, Department of Zoology genetics laboratory maintains a reference collection of genetic markers for each marine mammal species and will conduct species identification analysis.

Contaminant, lipid/fatty acid analysis and stable isotope analysis will be conducted from biopsies obtained from individual whales using collection procedures described in Matkin et al (2003). Genetic analysis conducted at the University of British Columbia using mtDNA haplotypes and nuclear DNA micro satellites will be used as necessary to identify the population of new groups or individuals (see Data Management and Quality Assurance attached to this proposal). Lipid/fatty acid analysis and OC contaminants analysis will be conducted on the blubber samples using the procedures detailed in Herman et al (2005) and in the Data Management and Quality Assurance statement. Stable isotopes will be determined from epidermis tissue from biopsy samples using standard procedures (Herman et al 2005). All analysis will be conducted by the Environmental Contaminant Laboratory, Northwest Fisheries Science Center (NWFSC), Seattle, WA. Although the NWFSC maintains a large reference library of values for contaminants/fatty acids and stable isotopes for potential prey species of killer whales, it will be necessary to augment their collection with samples from our regions, as values may change appreciably between areas. Collection of potential prey for analysis (including all species of salmon and marine mammals as available) will be a part of this project.

The primary research platform will be a 34' diesel inboard powered vessel capable of 18 knots that can sleep 3-4 individuals (R.V. *Natoa*). With sleeping accommodations and large fuel capacity, the R.V. *Natoa* can remain in the field for periods up to two weeks. This vessel will operate a total of 32 days under funding from this project (and an additional 25 days from the Alaska Sea Life Center funding), with days selected to maximize encounters with resident whales (AB pod) and the AT1 group during the early season (April/May) the late season (Aug/Sept) in order to compare food habits during the different periods.

#### C. Data Analysis and Statistical Methods

Because photographic and observational data are being made in the same format as during the past 22 field seasons and using the techniques now standardized for studying killer whales, the data will be comparable with other data collected around the North Pacific. Since we identify every individual in each pod of resident killer whales, and pod membership only changes through death or calf production, we can accurately assess changes in pods/population.

The report for the monitoring segment will include a summary of all field effort including that funded outside of this DPD, and will include a summary of the pods and individuals encountered and a status report on AB pod and the AT1 group. Changes within AB pod will be examined with consideration for the age and sex structure of the pod and maternal groups within the pod and related to the population model now under development. Trends in transient killer whale sighting rates and demographics will also be presented.

Feeding data will be summarized and field observations and data from scales (species and age) will be summarized and compared by area and by pod. In conjunction with the NWFSC we have used contaminant/fatty acid/stable isotope analysis to describe aspects of killer whale predation in other areas (Herman et al 2005, Krahn et al 2006, see Data Management and Quality Assurance). Analysis and publication for this project will follow the model presented in these papers. We will also compare chemical markers indicative of diet between pods and from different times of year (late winter/spring and late summer/fall). We will take into account that chemical markers usually indicate prey from approximately two months prior to the sample in temporal comparisons. Genetic analysis, when appropriate, will be conducted using the methods detailed in Matkin et al (2003) and will include mtDNA and nuclear DNA analysis. Track lines from whales tagged with satellite tracking devices will be presented and analyzed in GIS format. Tracks will be examined for patterns in movements, and in relation to topography, to known migratory pathways of prey and to areas of potential prey abundance.

Frame by frame input of identification data from exposed film into VAX and IBM PC computer systems will occur and identifications tabulated by pod and by individual. Copies of killer whale encounter data and vessel logs will be stored at the Alaska Sea Life Center and this data will be archived in the GIS database for potential future analysis. Frame by frame identification data will also be made available on disk. Copies of the GIS program and data base will be available by request to NGOS.

PC (Windows) compatible computers owned by NGOS will be used to analyze field data. The various long-term databases will be housed at NGOS offices and the Alaska Sea Life Center, although copies will be made available to other management agencies on request.

#### D. Description of Study Area

This project is part of an ongoing killer whale research in Prince William Sound and the Kenai Fjords region, Alaska (Matkin et al 2005). The overall study area stretches from the Nuka Bay, outer Kenai Peninsula region to Cordova on the eastern edge of Prince William Sound. However, the funding specifically requested in this proposal will be used primarily in western Prince William Sound and Kenai Fjords where likelihood of encountering the focal whales is most likely. We cannot predict the specific locations where encounters will occur.

#### E. Coordination and Collaboration with Other Efforts

The monitoring of killer whales and analysis of current data is part of a long-term program to investigate killer whale recovery, monitor populations and examine the interactions of killer whales with other species. Although Craig Matkin is the sole P.I. on this project, he will work closely with collaborators Russ Andrews at the Alaska Sea Life Center, who has designed the satellite tags and with Dave Herman and Peggy Krahn at the Northwest Fisheries Science Center, who conduct diet and contaminant analysis, to complete the project and Lance Barrett-Lennard who conducts the genetic analysis. As possible it will be integrated with near shore studies that focus on sea otters and with the

oceanographic studies of the Alaska Coastal Current. We will work as collaborators/consultants for work on humpback whale impact on herring studies (Jeep Rice, P.I.) should they be funded.

We have a record of community involvement and plan to continue work with the Youth Area Watch Program. In FY2008 this project will rely on approximately \$20,000 in project funds (primarily salaries) from the ASLC up to \$15,000 in additional analytical time provided by the NMFS, NWFSC, Environmental Contaminant Laboratory. Support from various foundations completes the overall program. In addition we are supported and work cooperatively with the NMFS regional office (Aleria Jensen) to provide observation and education of the tour boat fleet in the Prince William Sound/Kenai Fjords region. As a non-profit research institution familiar with private funding sources and cooperative programs, NGOS can work with the Trustee Council to maximize return for current and future funding.

#### III. SCHEDULE

## A. Project Milestones

Objective 1. Complete analysis and submit paper on oil spill effects on killer whales in Prince William Sound in April 2007 (submitted, working on review comments)

Objective 2. To prepare and launch field collection of data, including identification photos, prey samples and observations, biopsy samples and satellite tag attachments. Field work will begin in April 2008 and end by October 2008.

Objective 3. Conduct analysis on prey samples, biopsy samples, and plot results of tagging efforts. Completion date February 2008

Objective 4. Submit paper on population dynamics of resident killer whales by March 2008

Objective 5. Write Final report to be submitted April 2009

## B. Measurable Project Tasks

#### **FY08, 1st quarter (October 1, 2007-December 31, 2007)**

Final acceptance of oil spill effects paper and publication. Analysis of photographs from fieldwork. Workup satellite tag data in GIS format and update databases. Lipid/fatty acid, contaminant, stable isotope and genetic analysis.

## FY08, 2nd quarter (January 1, 2008-March 31, 2008)

January 23-27 Annual Marine Science Symposium Finish analysis of photographs from fieldwork and workup satellite tag data in GIS format and update databases. Lipid/fatty

acid, contaminant, stable isotope and genetic analysis completion. preparation of population dynamics paper and submission

# FY08, 3rd quarter (April 1, 2008-June 30, 2008)

Answer review comments on population dynamics paper. Prepare for April field work Conduct fieldwork in April (2 weeks) May (1 week) and June (1 week)

# FY08, 4th quarter (July 1, 2008- September 30, 2008)

Conduct fieldwork in July (2 weeks) and August (10 days) and September (10 days) Initiate analysis of 2008 data. Money is provided for attendance at the Marine Science Symposium (Jan 2009) for presentation of results. After winter analysis the final report will be completed for this 2 year project in April 2009

## C. Completion Date

Annual report will be submitted by September 30 each year. Final report to be submitted by late April 2009.

#### IV. RESPONSIVENESS TO KEY TRUSTEE COUNCIL STRATEGIES

# A. Community Involvement and Traditional Ecological Knowledge

There is great public concern and interest for killer whales in Prince William Sound and in Kenai Fjords. The expanding tourboat industry depends on a healthy killer whale population to attract and satisfy visitors and residents and the research and its results enrich the experience of visitors and residents. We have been closely involved with tourboat and recreational operators and residents by exchanging sighting information on a daily basis and providing updated catalogues of individual whales to enhance enjoyment of whale observation (Contact Dan McDonald, Kenai Fjords Tours, Seward Alaska and Tom Tougas, Renown Tours, Seward, Alaska). We have provided and continue to provide annual spring workshops in Seward detailing the biology of Alaskan killer whales. We are involved in the Youth Area Watch program, taking young students out to participate in our research (Contact Shu Salasky, Glacier School District). Publication of an updated identification catalogue that includes details of our research results and viewing guidelines has further sparked interest in these whales. Killer whales now draw thousands of visitors to the region each year.

We continue to collect observations and stories from native residents and others that will provide background for interpretation of our findings and place the work in a historical and cultural perspective. Some of these legends and stories are used to place our research in a broader context in our publication: "Killer Whales of Southern Alaska" (Matkin et al 1999).

# **B.** Resource Management Applications:

This study builds on a long-term database that gives us the ability to track the changes in killer whale populations in this region. Currently, resident killer whales are increasing in number except for the oil spill damaged AB pod, while the AT1 transients are in serious decline. This study will continue to examine these changes and hopefully help better explain and interpret them. The AT1 transients are listed as depleted under the Marine Mammal Protection Act. Killer whales are an important resource for the tour industry as well as a cultural resource for native and non-native cultures and tourboat and other human interaction should be managed effectively. We are currently working with the National Marine Fisheries Service National Marine Mammal Laboratory (Dr John Durban and Dr Paul Wade), Regional Management Office, Juneau, Alaska (Kaja Brix and Aleria Jensen) in providing data on vessel and whale interactions and assisting in formulation of management guidelines. Contaminant data from killer whales aids in monitoring of toxic chemicals that are moving into Alaskan waters from other regions (primarily southeast Asia) and can be an aide in promoting management of those chemicals on a worldwide basis. Data we collect on killer whale habitat use and important prey species could provide possibilities for management strategies that will encourage the recovery of the oil spill damaged killer whale groups.

## **PUBLICATIONS AND REPORTS:**

Annual/Final reports will be filed as scheduled. Published papers will include (1) a paper detailing the immediate and long-term effects of the *Exxon Valdez* oil spill on AB pod and the AT1 population.(2) a paper modeling the population dynamics of the southern Alaska resident killer whale population and

#### **PROFESSIONAL CONFERENCES:**

Papers developed using data collected under this contract will be presented at various meetings and conferences, including the annual Alaska Marine Science Symposium in Anchorage in January 2009. Support to attend this conference is requested in this proposal.

#### LITERATURE CITED

- Estes, J.A., M.T. Tinker, T.M. Williams, D.F. Doak 1998. Killer Whale Predation on Sea Otters Links Oceanic and Nearshore Ecosystems. Science 282: 473-476
- Herman, D.P., D.G. Burrows, P.R. Wade, J.W. Durban, C.O. Matkin, R.G. LeDuc, L.G. Barrett-Lennard, and M.M. Krahn. 2005. Feeding ecology of eastern North Pacific killer whales Orcinus orca from fatty acid, stable isotope, and organochlorine analyses of blubber biopsies. Mar Ecol. Prog. Ser.302:275-291

- Krahn, Margaret M., David P. Herman, Craig O. Matkin, John W. Durban, Lance Barrett-Lennard, Douglas G. Burrows, Marilyn E. Dahlheim, Nancy Black, Richard G. LeDuc and Paul R. Wade In Press. Use of chemical tracers in assessing the diet and foraging regions of eastern North Pacific killer whales. Marine Environmental Research
- Matkin, C. O., G. M. Ellis, L. G. Barrett-Lennard, H. Yurk, E. L. Saulitis, D. Scheel, P. Olesiuk and G. Ylitalo. 2003. Photographic and acoustic monitoring of killer whales in Prince William Sound and Kenai Fjords, *Exxon Valdez* Oil Spil Restoration Project Final Report (Restoration Project 03012 Final Report), North Gulf Oceanic Society, Homer, Alaska.
- Matkin, C. O., E. Saulitis, D. Maldini, J. Maniscalco and L. Mazzuca. 2005. Steller sea lion predation by killer whales in Kenai Fjords/Prince William Sound, Alaska. Pages 212-226 *in* T. R. Loughlin, S. K. Atkinson and D. G. Calkins, eds. Synopsis of research on Steller sea lions: 2001-2005. Alaska SeaLife Center's Steller Sea Lion Research Program, Seward, Alaska. 344 pp.
- Matkin, C.O., Ellis, G.M., Saulitis, E.L., Barrett-Lennard, L.G., & Matkin, D. 1999. *Killer Whales of Southern Alaska*. North Gulf Oceanic Society, Homer, Alaska.
- Saulitis, E.L., C.O. Matkin, K. Heise, L. Barrett Lennard, and G.M. Ellis. 2000.

  Foraging strategies of sympatric killer whale (*Orcinus orca*) populations in Prince William Sound, Alaska. Marine Mammal Science16(1):94-109.
- Saulitis, E., C. O. Matkin and F.H. Fay. 2005. Vocal repertoire and acoustic behavior of the isolated AT1 killer whale subpopulation in Southern Alaskaa. <u>Canadian Journal of Zoology</u> **83**: 1015-1029.
- Scheel, D., C. Matkin, E. Saulitis. 2001. Distribution of killer whale pods in Prince William Sound, Alaska over a thirteen-year period, 1984-1996. Marine Mammal Science 17(3).
- Ylitalo, G.M., C.O. Matkin, J. Buzitis, M. M. Krahn, L. L. Jones, T. Rowles, and J. Stein. 2001. Influence of Life-History Parameters on Organochlorine Concentrations in Free-Ranging Killer Whales (*Orcinus orca*) from Prince William Sound, Alaska.. The Science of the Total Environment 281: 183-203.

# Craig O. Matkin, B.A., M.S.

Executive Director, North Gulf Oceanic Society 3430 Main St. Suite B1, Homer, Alaska 99603 (907) 235-6295 (home) (907) 235-6590(office) comatkin@xyz.net

#### Education

B.A. in Biology, University of California, Santa Cruz 1974. MA. in Zoology, University of Alaska Fairbanks. 1980.

#### Experience

Currently: Director, North Gulf Oceanic Society, a non-profit research and education organization Adjunct faculty, University of Alaska, Anchorage, Lower Penninsula Campus

Mr. Matkin has conducted research on marine mammals in southern Alaska since 1977. He completed work on harbor seals and Steller sea lions and their interactions with fisheries in 1978-79. He initiated photo-identification work of killer whales and humpback whales in Prince William Sound in 1977. Since 1982 he has been employed by the North Gulf Oceanic Society and has worked under numerous contracts from the National Marine Mammal Laboratory, NMFS; the U.S. Fish and Wildlife Service; the Sea Grant Marine Advisory Program; Alaska Council on Science and Technology, U.S. Marine Mammal Commission Hubbs Sea World Research Institute, the Exxon Valdez Trustee Council and the Alaska Sea Life Center. He has directed the NGOS long-term photo-identification project examining killer whale population dynamics in southern Alaska since 1984. He has conducted population/distribution/genetics research on humpback whales in Prince William Sound and western Alaska. He has specialized in biopsy sampling of various cetaceans including killer whales, humpback whales, and sperm whales. He directed work contracted by the Exxon Valdez Oil Spill Trustee Council and National Marine Fisheries Service assessing the impacts of the Exxon Valdez Oil Spill on killer whales for the past 12 years (1989-2001) and currently supervises a killer whale research program that extends from southeastern Alaska to the Eastern Aleutians. He has examined environmental contaminant levels in killer whales and humpback whales in Alaskan waters using biopsy sampling techniques. Currently he is a member of the Alaska Scientific Review Group, advising the National Marine Fisheries Service on the status of marine mammal stocks in Alaska.

Mr. Matkin has extensive experience in the operation and maintenance of commercial fishing and research vessels and has operated commercial vessels in southern Alaska since 1978. He has owned and operated a salmon and herring purse seine vessel since 1984. His commercial fishing experience includes Dungeness crab and Tanner crab pot fishing, salmon seining and gillnetting, herring seining, and roe-on-kelp impoundment.

#### Selected Publications

- Matkin, CO. and E. Saulitis. 1994. Killer whale (*Orcinus orca*): Biology and Management in Alaska. U.S. Marine Mammal Commission, Washington D.C. 80pp. Contract T75135023.
- Matkin, C.O., G.M. Ellis, M.E. Dahlheim, and J. Zeb. 1994. Status of killer whale pods in Prince William Sound 1985-1992. *In*: T. Loughlin, *ed*. Marine Mammals and the *Exxon Valdez*. Academic Press, San Diego.
- Matkin C.O., Matkin D.R., Ellis G.M., Saulitis E, and D. McSweeney. 1997. Movements of Resident Killer-Whales between Southeastern and Prince-William-Sound, Alaska Marine Mammal Science: 13(3) Pp. 469-475.
- Matkin, C.O., G. Ellis, , E Saulitis, L. Barrett-Lennard and D. Matkin. 1999. *Killer Whales of Southern Alaska*. North Gulf Oceanic Society, Homer, Alaska
- Matkin, C.O., G. Ellis, P. Olesiuk and E. Saulitis. 1999. Association patterns and inferred genealogies of

- resident killer whales, Orcinus orca, in Prince William Sound, Alaska. Fisheries Bulletin
- Saulitis, E.L., C.O. Matkin, L. Barrett-Lennard, K. Heise and G. Ellis. 2000. Foraging strategies of sympatric killer whale (*Orcinus orca*) populations in Prince William Sound, Alaska Marine Mammal Science, 16(1)94-109.
- Scheel, D. C. O. Matkin, and E. Saulitis 2001. Distribution of killer whale pods in Prince William Sound, Alaska over a 13 year period 1984-1996. Marine Mammal Science. 17(3).
- Ylitalo, G.M., C.O. Matkin, J. Buzitis, M. M. Krahn, L. L. Jones, T. Rowles, and J. Stein. 2001. Influence of Life-History Parameters on Organochlorine Concentrations in Free-Ranging Killer Whales (*Orcinus orca*) from Prince William Sound, Alaska.. The Science of the Total Environment 281:183-203.
- Saulitis, E., C. O. Matkin and F.H. Fay. 2005. Vocal repertoire and acoustic behavior of the isolated AT1 killer whale subpopulation in Southern Alaskaa. Can J Zool 83: 1015-1029.
- Matkin, C. O., E. Saulitis, D. Maldini, J. Maniscalco and L. Mazzuca. 2005. Steller sea lion predation by killer whales in Kenai Fjords/Prince William Sound, Alaska. Pages 212-226 *in* T. R. Loughlin, S. K. Atkinson and D. G. Calkins, eds. Synopsis of research on Steller sea lions: 2001-2005. Alaska SeaLife Center's Steller Sea Lion Research Program, Seward, Alaska. 344 pp.
- Herman, D.P., D.G. Burrows, P.R. Wade, J.W. Durban, C.O. Matkin, R.G. LeDuc, L.G. Barrett-Lennard, and M.M. Krahn. 2005. Feeding ecology of eastern North Pacific killer whales Orcinus orca from fatty acid, stable isotope, and organochlorine analyses of blubber biopsies. Mar Ecol. Prog. Ser.302:275-291
- Krahn, Margaret M., David P. Herman, Craig O. Matkin, John W. Durban, Lance Barrett-Lennard, Douglas G. Burrows, Marilyn E. Dahlheim, Nancy Black, Richard G. LeDuc and Paul R. Wade In Press.

Use of chemical tracers in assessing the diet and foraging regions of eastern North Pacific killer whales. Marine Environmental Research

#### Collaborators:

Lance Barrett-Lennard Vancouver Public Aquarium, Vancouver, B.C. Canada

Russ Andrews, Alaska Sea Life Center

John Durban, National Marine Mammal Laboratory

Dave Herman, Northwest Fisheries Science Center

Peggy Krahn, Northwest Fisheries Science Center

Graeme Ellis Pacific Biological Station, Nanaimo, B.C. Canada

Peter Olesiuk Pacific Biological Station, Nanaimo, B.C. Canada

Eva Saulitis, North Gulf Oceanic Society, Homer, Alaska

David Sheel Alaska Pacific University, Anchorage, Alaska

Jan Straley, University of Alaska Southeast, Sitka, Alaska

Paul Wade National Marine Mammal Laboratory, Seattle, WA

Harald Yurk University of British Columbia, Vancouver, B.C. Canada

# **Budget Justification**

Monitoring, Tagging, Feeding Studies, and Restoration of Killer Whales in Prince William Sound/Kenai Fjords in 2008 Project 080742

# Total Request for FY 08 = \$129.6K

Second year extension

#### Personnel: \$34.2K

Craig Matkin is the P.I., the operator of the vessel, and field biologist and will be leader for the duration of the project. Time is included for final report and work on publications. Eva Saulitis is a field biologist/data analyst and will be integral to completion of field and analytical aspects of the project

#### Travel: \$1.3K

Travel by Craig Matkin to Anchorage to attend and present results at annual science meetings in January 2008

#### Contractual: \$38.5 K

The vessel contract (34' R.V. *Natoa*, diesel inboard 40 days @475/day) is necessary for completion of field work including photoidentification, tagging, long term observation of feeding habits, and sampling for chemical analysis of food habits. This reflects reduced participation by the ASLC and the direction of their funds toward western Alaska studies. A spatial analyst/statistician will be needed to assemble and analyze tagging and feeding data and initiate a paper detailing these results. Final photoidentification and comparision with other North Pacific catalogues is included here as well as updating our electronic catalogue.

#### Commodities: \$34.1K

Monies to cover communication (includes phone use in office and on boat and internet connections, satellite phone, etc), and food and fuel due to for 40 days field time. Film and processing will be needed for photoidentification of individual killer whales. The 2008 project will use 8 satellite tags and satellite tagging equipment including crossbows.

#### **Indirect: \$10.8K (10% NGOS)**

Used to maintain both field and office equipment and purchase replace components, use and maintenance of office space, pay for bookkeeping and support services, publishing costs, copying, and shipping costs.

#### **Indirect: 10.7K (9% NOAA)**

Standard indirect charge applied by NOAA to all contracts processed and managed by the agency.

October 1, 2007 - September 30, 2008

Budget Cetegory	Authorized	Proposed					
Budget Category:	FY 2007	FY 2008					
Personnel	\$34.0	\$34.2					
Travel	\$0.7	\$1.3					
Contractual	\$31.0	\$38.5					
Commodities	\$37.2	\$34.1					
Equipment	\$0.0	\$0.0	LONG RANGE FUNDING REQUIREMENTS				
Subtotal	\$102.9	\$108.1					
Indirect - 10%	\$10.3	\$10.8					
Non-Agency PJ Total	\$113.2	\$118.9					
NOAA - G&A - 9%	\$10.2	\$10.70					
Project Total	123.4	129.6					
FTE	0.6	0.7	Dollar Amounts are Shown in Thousands of Dollars				
Other Resources	\$60.0	\$35.6					

Changed PJ # to 080742 on this spreadsheet and total of request on Summary to \$129.6. The spreadsheet and the justification match.

Comments: The Northwest Fisheries Science Center, Environmental Contaminant Lab will provide up to 15,000 in additional analytical services. Funds were added in FY2008 for construction of Final Report for the two year project

All permanant equipment will be provided by NGOS through grants from foundations and maintenance provided through

NGOS indirect monies

**FY08** 

Project Number: 080742

Project Title: Monitoring, Tagging, Feeding Studies, and

Restoration of Killer Whales

Name: North Gulf Oceanic Society - NOAA

Rev 8/1/07

October 1, 2007 - September 30, 2008

Personnel Costs:			Months	Monthly		
Name	Position Description		Budgeted		Overtime	
Craig Matkin Eva Saulitis Craig Matkin	P.I., Field Biologist Field Biologist, Data analysis - Drafting, revision, finalization of final repor		4.0 2.5 1.0	5100.0 3500.0 5100.0		
	Subtotal		7.5	8.6	0.0	
Personnel Total						
Travel Costs:	Fravel Costs: Ticket Round Total Daily					
Description		Price	Trips	Days	Per Diem	
Annual Anchorage Science	Meeting 2009	850.0	1	3	150.0	

**FY08** 

Rev 8/1/07

Project Number: 080742

Project Title: Monitoring, Tagging, Feeding Studies, and

Restoration of Killer Whales

Name: North Gulf Oceanic Society - NOAA

October 1, 2007 - September 30, 2008

Contractual Costs:	
Description	
Vessel Contract (34' R.V. Natoa, deiisel inboard) 40days @ 480/day	
Contaminant/Lipid-fatty acid/stable isotope analysis (12 units @ 1000 apiece)	
GIS analysis	
PhotoID/Catalogue	
Contractual Total	
Commodities Costs:	
Description	
2 GOOTIPHOTI	
Misc tagging equipment	
8 satellite tags @2800 apiece	
Field Food (\$40/day for 40 days)	
Fuel (\$150/day for 40 days)	
Film, Photo processing	
Communication, Tracking, Shipping, and Misc Equip	
Commodities Total	

**FY08** 

Project Number: 080742

Project Title: Monitoring, Tagging, Feeding Studies, and

Restoration of Killer Whales

Name: North Gulf Oceanic Society - NOAA

Rev 8/1/07

October 1, 2007 - September 30, 2008

New Equipment Purchases:	Number	Unit	
Description	of Units	Price	
Those purchases associated with replacement equipment should be indicated by placement of an R.		ipment Total	
Existing Equipment Usage:		Number	
Description		of Units	

**FY08** 

Project Number: 080742

Project Title: Monitoring, Tagging, Feeding Studies, and

Restoration of Killer Whales

Name: North Gulf Oceanic Society - NOAA